

SC3.10 Masig (Yorke) Island maps



LEGEND

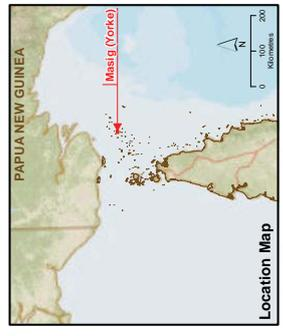
Local Government Infrastructure Plan

- LGIP Area
- Boundaries and Features
- Road
- LGA

Data Sources:
 Unless stated below all landuse, road, or natural feature data shown is from the Strategic Landuse Plan (SLUP) by the RPS Group 2010.
 Community Consultation 2013: Local Names, Places and Identified Facilities
 Local Government Infrastructure Plan
 LGA Boundaries: Terrain data and flooding layers
 AECOM: all strategic framework, zoning and local area plan data is modified from the SLUP and DNRM source data.
 James Cook University: Coastal Hazard and Coastal Inundation where shown.
 Bruce Atkinson: State of Queensland (Department of Environment and Heritage Protection), 2014
 Bathurst: Power.Aus: @ Public Safety Business Agency (PSBA), QLD Government, 2014
 Location Map: Base Data:
 Local Government Infrastructure Plan: ESRI, Streets-Scene, Esri, HERE, DeLorme, USGS, Intermap, inc, swisstopo, NAVIC, NRCAN, Esri, Japan, METI, Esri China (Hong Kong), Esri (Thailand), TomTom, MapmyIndia, © OpenStreetMap contributors, and the GIS User Community
 Main: Mapbox: Imagery © SBBP, 2011 (for area within Masig LGA)
 Masig (Toorle) Imagery (for the area outside Masig LGA)
 Declaration
 AECOM does not warrant the accuracy or completeness of information displayed in the map and any person using it does so at their own risk. AECOM shall bear no responsibility or liability for any errors, omissions, or inaccuracies in the information. Where not part of the project, AECOM shall not be responsible for the accuracy of the information. The information is provided for informational purposes only and is not intended to be used for any other purpose. The information is provided as is and is not intended to be used for any other purpose. The information is provided as is and is not intended to be used for any other purpose. The information is provided as is and is not intended to be used for any other purpose.

Projection:GDA 1994 MGA Zone 54 Datum:GDA 1994

Approx. Scale @A3 1:10,000



Location Map
 Local Government Infrastructure Plan
 LGIP Area – Masig (Toorle) Island



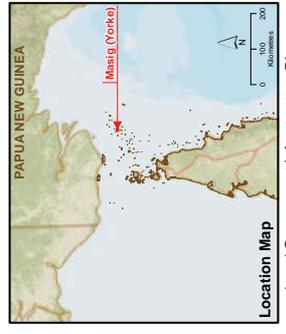

LEGEND
 Local Government Infrastructure Plan

-  Airstrip
-  Transport Infrastructure
-  Boundaries and Features
-  Cadastral Boundaries
-  LGA

Note: This field is not trunk infrastructure for the purposes of the LCIIP. This item has been included for information purposes only.

Data Sources: Unless stated below all landuse, road, or natural feature data shown is from the Strategic Landuse Plan (SLUP) by the RPS Group 2010. Community Consultation 2013: Local Names, Places and Identified Facilities (LIP) by the RPS Group 2010. LGA Boundaries: Terrain data and flooding layers AECOM, all strategic framework, zoning and local area plan data is modified from the SLUP and DNRM source data. James Cook University: Coastal Hazard and Coastal Inundation where shown. Esri: ArcGIS. © State of Queensland (Department of Environment and Heritage Protection), 2014. Baseline: Esri: ArcGIS. © Public Safety Business Agency (PSBA), QLD Government, 2014. Location: Masig Island. Data: Esri: ArcGIS. Sources: Esri, HERE, DeLorme, USGS, Intermap, increment P Corp., NRCAN, Esri Japan, METI, Esri China (Hong Kong), Esri (The Land), TomTom, MapmyIndia, © OpenStreetMap contributors, and the GIS User Community. Main: Masig Island. Masig (Torres) Island. Imagery © 2011, for areas within Masig LGA. Imagery © 2011, Imagery (for the area outside Masig LGA) DeLorme. AECOM does not warrant the accuracy or completeness of information displayed in the map and any person using it does so at their own risk. AECOM shall bear no responsibility or liability for any errors, omissions, or inaccuracies in the information shown on the map. The information is provided as a general guide only and should not be used for any specific purpose. The information is provided as a general guide only and should not be considered a legally enforceable contract. The information is provided as a general guide only and should not be considered a legally enforceable contract. The information is provided as a general guide only and should not be considered a legally enforceable contract. The information is provided as a general guide only and should not be considered a legally enforceable contract.

Projection: GDA 1994 MGA Zone 54 Datum: GDA 1994
 Approx. Scale @ A3 1:10,000



Location Map
 Local Government Infrastructure Plan
 Transport Infrastructure – Masig (Torres) Island



